

REVIEW OF POLLING DISTRICTS AND POLLING PLACES AND POLLING STATIONS 2024

Introduction

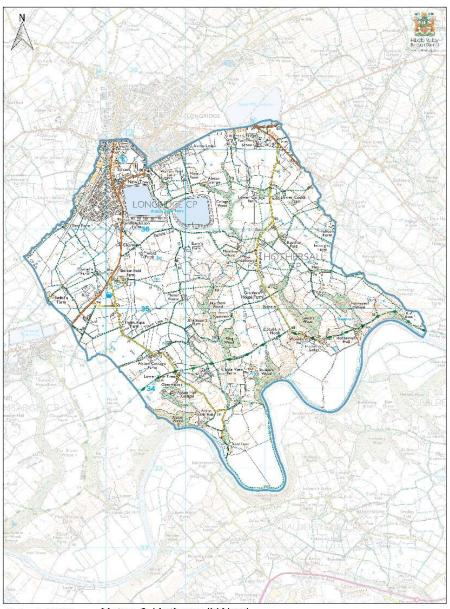
Within each local authority area, legislation requires councils to carry out reviews of the Polling Districts and Polling Places in that area. The Ribble Valley Borough Council area is divided into polling districts, with one or more polling districts making up a Ward, and with a polling place being an area or building within a polling district in which a polling station is situated.

The Electoral Registration and Administration Act 2013 governs the timings of compulsory reviews. The next compulsory review is due to commence in the 16-month period beginning on 1 October 2023. A council can conduct a review at any time, but it will still have to conduct a full review during the compulsory timeframe.

This document has been distributed to disability groups, charities, political parties, Ward Councillors, Parish Councils and County Councillors. The proposals within this document will be consulted on, and comments received will be considered before final recommendations are made.

Polling District and Polling Station Review 2024: Including (Acting) Returning Officer's Representation

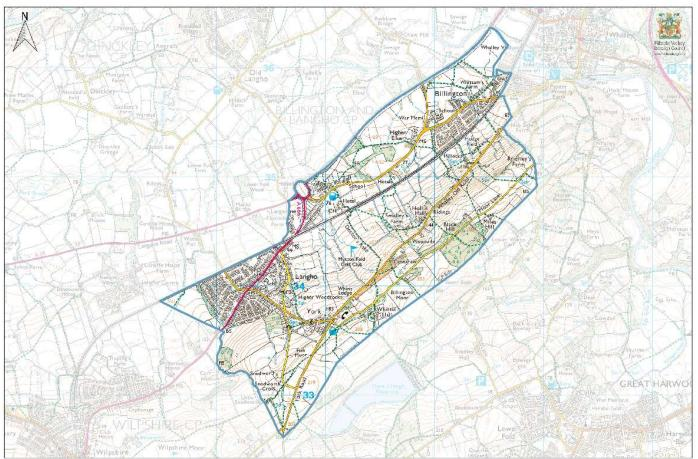
Ward	Alston and Hot	ston and Hothersall											
Parliamentary Constituency pre - boundary review	Ribble Valley (County Constitu	uency										
Future Parliamentary Constituency	Ribble Valley (County Constitu	uency										
Polling District, letters, and name 1 December 2023	Parish	Polling place Disabled Access Disabled Postal Voters Disabled Voters Disabled Voters Disabled Voters Disabled Postal											
CG Alston	Alston Ward, Longridge Town Council	Rooms, St comment comments to be made to											
CX1 Hothersall	Hothersall	Uckton Rooms, St Lawrence Church, 2 Lower Lane, Longridge PR3 3SL	Yes	113	24	88	No comment	No comments received	No changes to be made to the Polling District or Pollng Place				



Scale: 1:19,304 Alston & Hothersall Ward

Date: 27 Apr 2018 © Own copyrig *t and database rights 2018 Ordinance Sc. roey 100018941. You are permitted to use this data solely to enable you correspond to, or interact with, the organisation that provided you with the data. You are not per nitted to copy, sub-lineace, distribute or sell any of this data to cred pathes in any form.

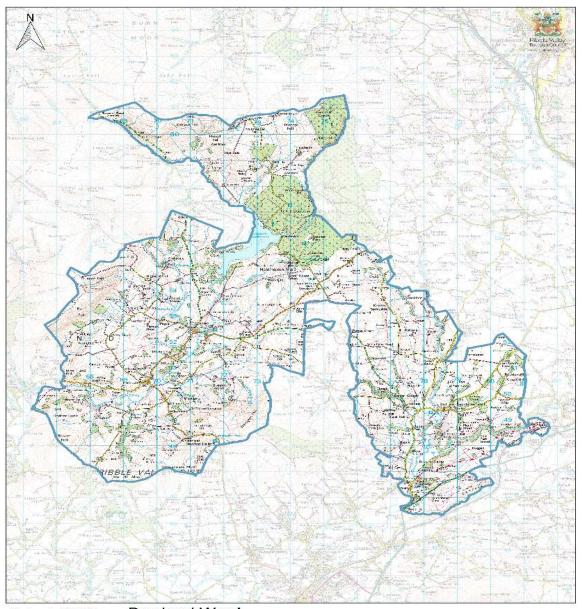
Ward	Billington	Billington & Langho										
Parliamentary Constituency pre - boundary review	Ribble Va	lley County C	Constitue	ncy								
Future Parliamentary Constituency	Ribble Va	lley County C	Constitue	ncy								
Polling District, letters and name 1 December 2023	Parish	Polling place	Disabled Access	Total Electora te	Postal Voters	Voters in person	Acting) Returning Officer Representations	Consultation Response	(Acting) Returning Officer Final Recommendations			
DE Billington	Langho Ward, Billington & Langho	Portakabin, adjacent to Hodgefield, Billington Gardens, Billington, BB7 9LU	Yes	926	84	842	No comment	It would improve transparency if the Parish Description for DE polling place was 'Billington Ward, Billington & Langho', to clearly distinguish it from DF, correctly described as 'Langho Ward, Billington & Langho'	The comment received relates to the description of the Parish and not the Polling Place. No changes to be made to the Polling Place District or Polling Place			
DF Langho	Langho Ward, Billington & Langho	Mytton Fold Hotel, Whalley Road, Langho, Blackburn BB6 8AB	Yes	1625	206	1419	No comment	In respect of DF, the polling place could be much more centrally located than Mytton Fold Hotel. Even though the location is very comfortable in many respects, the average voter without a car has a much longer walk than any possible location in the centre of Langho. Admittedly, there are not too many alternatives to suggest, but St. Marys R.C. Church Hall in York Lane was previously much better located for walking voters - could Ribble Valley enquire about the current situation at this location?	Having considered the consultation response and an assessment of the building, its location and accessibility to voters by foot it is proposed that the Polling Place revert to St Mary's Hall R.C York Ln, Langho, Blackburn BB6 8DW			



Scale: 1:15,340 Billington & Langho Ward

Date: 27 Apr 2018 © Grown copyright and delabase rights 2015 Ordnance St. new 1000:5641. You are permitted to use this data solely to chabe you as respond to, or interact with, the organisation that, provided you with the data. You are not permitted to copy, subfractice, distribute or set any of this data to third parties in any form.

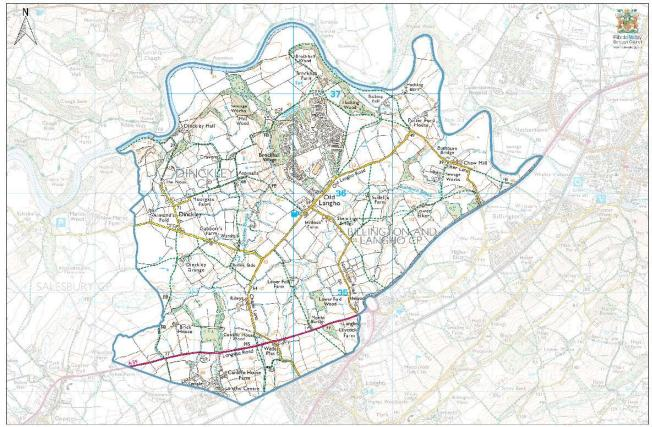
Ward	Bowland	owland										
Parliamentary Constituency pre - boundary review	Ribble Val	ley County Cons	tituency									
Future Parliamentary Constituency	Ribble Val	ley County Cons	tituency									
Polling District, letters and name 1 December 2023	Parish	Polling place	Disabled Access	Total Electorat e	Postal Voters	Voters in person	(Acting) Returning Officer Representations	Consultation Response	(Acting) Returning Officer final recommendations			
SD Bolton By Bowland	Bolton By Bowland Gisburn Forest and Sawley	Bolton By Bowland Village Hall, Main Street, Bolton By Bowland BB7 4NS	Yes	406	34	372	No comment	No response received	No changes to be made to the Polling District or Polling Place			
SJ Newton in Bowland	Newton in Bowland	Newton in Bowland Village Hall, Dunsop Bridge Road, Newton in Bowland BB7 3DZ	Yes	236	18	218	No comment	Newton village hall seems to suit all requirements as it is. I wouldn't like to see any change.	No changes to be made to the Polling District or Polling Place			
SF Sawley	Bolton By Bowland, Gisburn Forest and Sawley	Sawley Village Hall, The Old School, Sawley, BB7 4LE	Yes	284	31	253	No comment	No response received	No changes to be made to the Polling District or Polling Place			
SI1 Easington	Easington Ward, Slaidburn & Easington	Slaidburn Village Hall, The Green, Slaidburn BB7 3ES	Yes	49	5	44	No comment	No response received	No changes to be made to the Polling District or Polling Place			
SI2 Slaidburn	Slaidburn Ward, Slaidburn & Easington	Slaidburn Village Hall, The Green, Slaidburn BB7 3ES	Yes	229	11	218	No comment	No response received	No changes to be made to the Polling District or Pollng Place			



Scale: 1:59,207 Bowland Ward

Date: 27 Apr 2018 © Own copyright and database rights 2018 Ordinance Survey 100018941. You are permitted to use this data solely to enable you to respond to, or interact with, the organisation that provided you with the data. You are not permitted to copy, sub-licence, distribute or sell any of this data to third parties in any form.

Ward	Brockhall & D	Dinckley									
Parliamentary Constituency pre - boundary review	Ribble Valley	County Constituend	у								
Future Parliamentary Constituency	Ribble Valley	ibble Valley County Constituency									
Polling District, letters, and name 1 December 2023	d Parish	d Access									
DK Brockhall and Old Langho	Old Langho Ward, Billington & Langho	The Avenue Hotel, Brockhall, Brockhall Village, Old Langho, BB6 8AY	Yes	1224	164	1160	No comment	No response received	No changes to be made to the Polling District or Pollng Place		
DG Dinckley	Dinckley	The Avenue Hotel, Brockhall, Brockhall Village, Old Langho, BB6 8AY	Yes	86	16	70	No comment	No response received	No changes to be made to the Polling District or Pollng Place		



Scale: 1:15,743

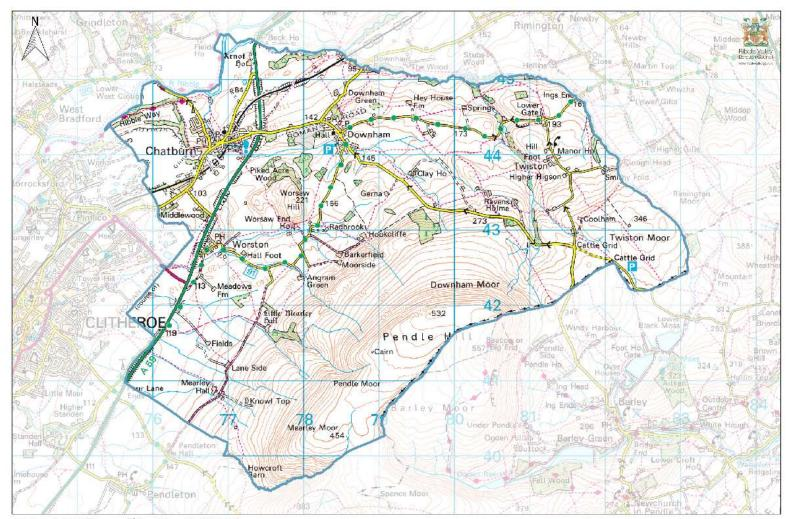
Brockhall & Dinckley Ward

Date: 27 Apr 2018

© Grown copyright and delutations rightly 2015 Onlinence Survey (2001)56/11. You are permitted to use this deluta solely to enable you us respond to, or interact with, the organisation that, provided you with the data. You are not permitted to copy. It has been been a provided you with the data. You are not permitted to copy. It has been been a provided you with the data. You are not permitted to copy.

Ward	Cha	atburn										
Parliamentary Constituency pre - boundary review	Rib	ble Valley County Co	onstituenc	у								
Future Parliamentary Constituency	/ Per	ndle & Clitheroe Cour	nty Consti	tuency								
	olling District Parish Polling placers and name December 2023 Chatburn Chatburn Vi		Disable d Access	Total Electorat e	Postal Voters	Voters in person	Acting) Returning Officer Representation	Consultation Response	(Acting) Returning Officer final recommendati on			
CO Chatburn	atburn	Chatburn Village Hall, Downham Road, Chatburn BB7 4AU.	Yes	872	88	784	The Methodist Chapel has been used previously and which is in a better location as it is set back from the main road.	I would like the Polling Station in Chatburn to be returned to the Methodist Chapel off Downham Road. It is ideal with plenty of room and easy access with no steps. The Village Hall on Downham Road which has been used in recent Elections is difficult to access, with the steps at the front door very awkward because of the proximity of the Bus Stop and being near to the road.	Polling place to be relocated to Chatburn Methodist Church Hall, 2 Pendle Ave, Chatburn, Clitheroe BB7 4AX			

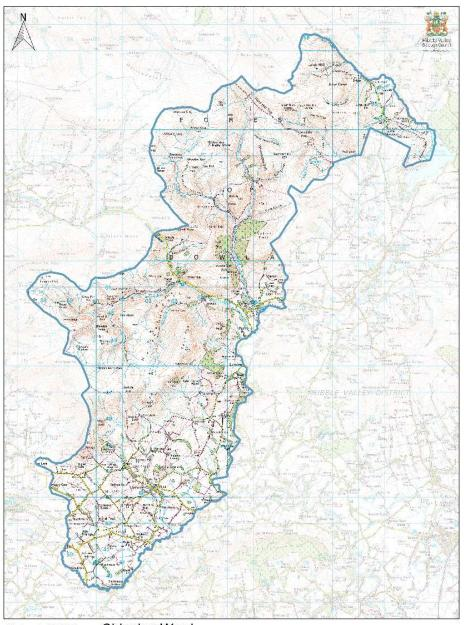
								Also exiting the Village Hall through the back door can be difficult. A move back to the Chapel would make sense on Health and Safety grounds and would make it easy for residents to cast their vote.	
CP1 Downham	Downham	Downham Village Hall, Pendle Road, Downham, BB7 4BR	Yes	102	12	98	No comment	No response received	No changes to be made to the Polling District or Pollng Place
CP2 Twiston	Twiston	Downham Village Hall, Pendle Road, Downham, BB7 4BR	Yes	60	13	49	No comment	No response received	No changes to be made to the Polling District or Pollng Place
CU1 Mearley	Worston & Mearley	Worston Mission Rooms, West Lane, Worston, Clitheroe BB7 1AQ	No	14	1	13	No comment	No response received	No changes to be made to the Polling District or Pollng Place
CU2 Worston	Worston & Mearley	Worston Mission Rooms, West Lane, Worston, Clitheroe BB7 1AQ	No	72	5	67	No comment	No response received	No changes to be made to the Polling District or Pollng Place



Scale: 1:24,795 Chatburn Ward

Date: 27 Apr 2018 © Grown copyright and database rights 2018 Ordinance Survey (2001)841. You are permitted to use this data solely to enable you up respond to, or interact with, the organisation that provided you with the data. You are not permitted to copy, sub-licence, distribute or set any of this data to third parties in any form.

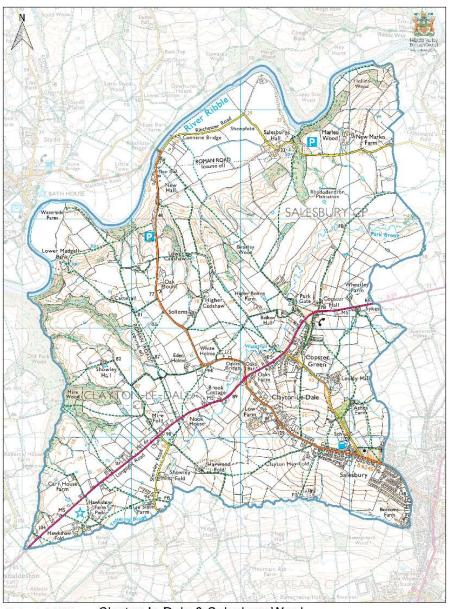
Ward	Chipping											
Parliamentary	Ribble Valle	y County Constituenc	;y									
Constituency pre -												
boundary review												
Future Parliamentary	Ribble Valle	oble Valley County Constituency										
Constituency												
Polling District, letters and name 1 December 2023	Parish	Access Electorate Voters person Returning reponse Returning Officer Godficer Final Representations										
CM1 Bowland	Bowland Ward, Bowland with Leagram	Chipping & District Memorial Hall Garstang Road, Chipping PR3 2QH	Yes	55	9	46	No Comment	No response received	No changes to be made to the Polling District or Pollng Place			
CM2 Leagram	Leagram Ward, Bowland with Leagram	Chipping & District Memorial Hall Garstang Road, Chipping PR3 2QH	Yes	81	7	74	No comment	No response received	No changes to be made to the Polling District or Pollng Place			
CM3 Chipping	Chipping	Chipping & District Memorial Hall Garstang Road, Chipping PR3 2QH	Yes	905	101	804	No comment	No response received	No changes to be made to the Polling District or Pollng Place			
SG Bowland Forest Higher Division	Bowland Forest Higher Division	Dunsop Bridge Village Hall, Trough Road, Dunsop Bridge BB7 3BG	Yes	121	12	109	No comment	No response received	No changes to be made to the Polling District or Pollng Place			



Scale: 1:60,183 Chipping Ward

Date: 27 Apr 2018 © Own copyright and database rights 2018 Ordinance Survey 1,000,5941. You are permitted to use this data solely to enable you to respond to, or interact with, the organisation that provided you with the data. You are not permitted to copy, sub-licence, distribution or sell any of this data to third paties in any form.

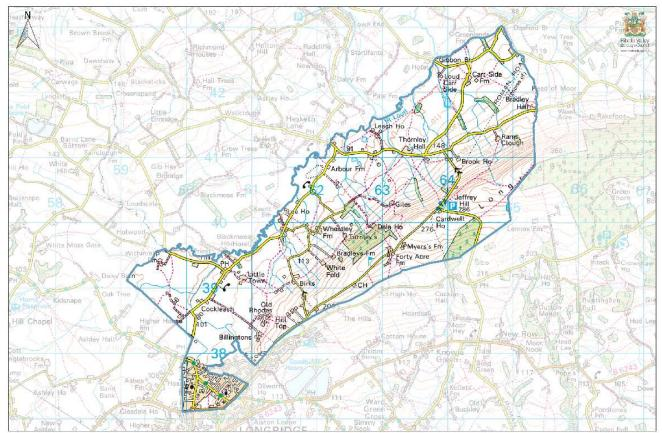
Ward	Clayton Le	Dale & Salesbury										
Parliamentary Constituency pre - boundary review	Ribble Valle	ibble Valley County Constituency										
Future Parliamentary Constituency	Ribble Valle	ibble Valley County Constituency										
Polling District, letters and name 1 December 2023	Parish	Access Electorate Voters person Returning Officer Representa tions nresponse No No No No										
DH Clayton-Le Dale	Clayton-Le- Dale	Salesbury Memorial Hall, Ribchester Road Clayton-Le-Dale BB1 9HT	Yes	1043	136	907	No comment	No response received	No changes to be made to the Polling District or Pollng Place			
DI Salesbury	Salesbury	Salesbury Memorial Hall, Ribchester Road Clayton-Le-Dale BB1 9HT	Yes	334	45	289	No comment	No response received	No changes to be made to the Polling District or Pollng Place			



Scale: 1:14,068 Clayton-le-Dale & Salesbury Ward

Date: 27 Apr 2018 © Orown oppyright and database rights 20:9 Ordnance Survey 1:000:0941. You are permitted to use this data solely to enable you consecuted by on interest with the data. You are not permitted to use this data solely to enable you consecuted by on interest with the data. You are not permitted to use this data solely to enable you consecuted by on interest.

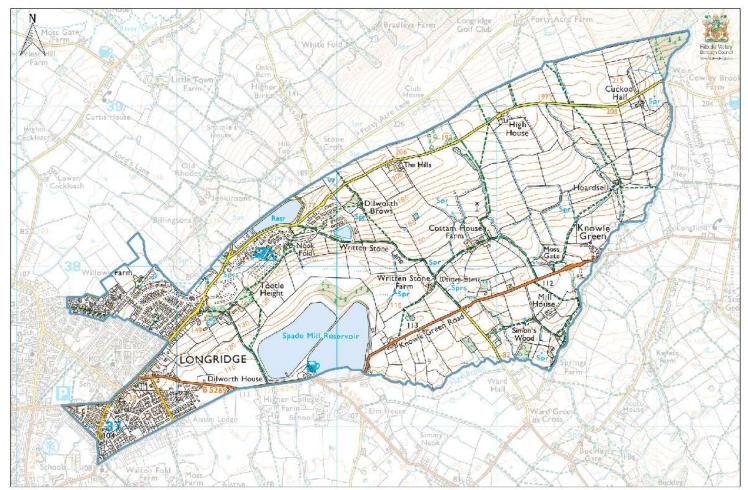
Ward	Derby & Th	ornley									
Parliamentary Constituency pre - boundary review		Ribble Valley County Constituency									
Future Parliamentary Constituency	Ribble Valle	Ribble Valley County Constituency									
Polling District, letters and name 1 December 2023	Parish	Polling place	Disable d Access	Total Electorate	Postal Voters	Voters in person	(Acting) Returning Officer Represen tations	Consultat ion response	(Acting) Returning Officer final recomme ndations		
CH2 Derby	Derby Ward, Longridge Town Council	Longridge Civic Hall, Calder Avenue, Longridge Preston PR3 3HJ	Yes	2253	227	2026	No comment	No response received	No changes to be made to the Polling District or Pollng Place		
CN Thornley	Thornley with Wheatley	Ferraris Country House, Chipping Lane, Thornley, Longridge PR3 2TB	Yes	273	42	231	No comment	No response received	No changes to be made to the Polling District or Pollng Place		



Scale: 1:24,126 Derby & Thornley Ward

Date: 27 Apr 2018 © Grown copyright and distallate rights 2018 Ordnance St. new 100016911. You are permitted to use this data solely to enable you us respond to, or interact with, the organisation that provided you with the data. You are not permitted to copy. s. bitcome, distribute or set any of this data to third parties in any form.

Ward	Dilworth	ilworth										
Parliamentary	Ribble Valle	bble Valley County Constituency										
Constituency pre -												
boundary review												
Future	Ribble Valle	ey County Constitu	ency									
Parliamentary												
Constituency												
Polling District, letters, and name 1 December 2023	Parish	Polling place Disabled Access										
CH1 Dilworth	Dilworth Ward, Longridge Town Council	Longridge Civic Hall, 1 Calder Avenue, Longridge Preston PR3 3HJ	Yes	2283	263	2020	No comment	No response received	No changes to be made to the Polling District or Pollng Place			

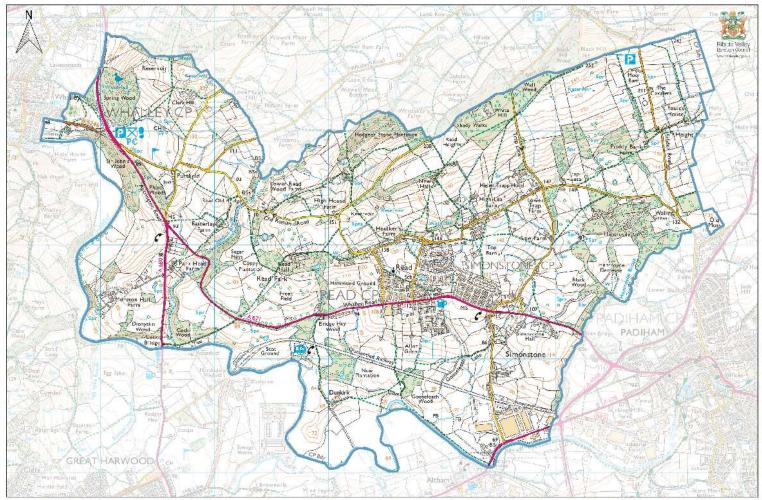


Scale: 1:11,091 Dilworth Ward

Date: 27 Apr 2018 © Grown copyright and database rights 2019 Ordinance Survey 1000;55/11. You are permitted to use this data solely to enable you us respond to, or interact with, the organisation that provided you with the data. You are not permitted to copy, so believes, distribute or self-any of this data to third parties in any form.

Ward	East Whalley,	Read & Simonstone										
Parliamentary Constituency pre - boundary review	Ribble Valley (Ribble Valley County Constituency										
Future Parliamentary Constituency	Pendle and Cli	Pendle and Clitheroe County Constituency										
Polling District, letters and name 1 December 2023	Parish											
CI Read	Read	Read & Simonstone Village Hall, East View, Read BB12 7HR	Yes	1124	109	1015	No comment	No response received	No changes to be made to the Polling District or Pollng Place			
CV2 East Whalley	East Whalley Ward, Whalley	Read & Simonstone Village Hall, East View, Read BB12 7HR	Yes	76	10	66	No comment	No response received	No changes to be made to the Polling District or Pollng Place			
CY Simonstone	Simonstone	Old C of E School, School Lane, Simonstone, Burnley BB12 7PS	Yes	981	133	848	No comment	No response received	No changes to be made to			

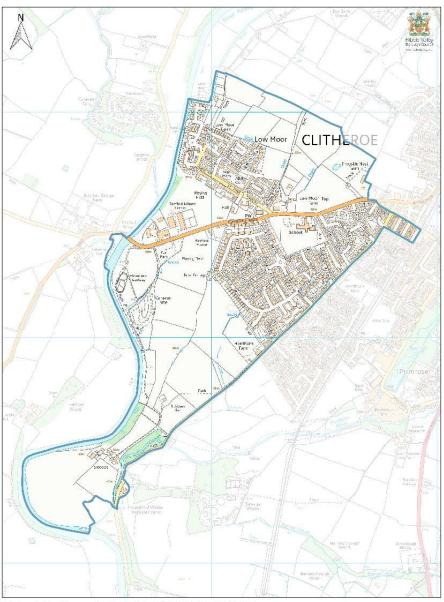
					the Polling District or
					Pollng Place
					Place



Scale: 1:16,051 East Whalley, Read & Simonstone Ward

Date: 27 Apr 2018 © Crown copyright and database rights 2018 Ordnance Survey 1:000:55/11, You are permitted to use this data solely to enable you are reported to, or interact with, the organisation that, provided you with the data. You are not permitted to copy. substitute or set any of this data to third parties in any form.

Ward	Edisford and	Edisford and Low Moor									
Parliamentary Constituency pre -	Ribble Valle	Ribble Valley County Constituency									
boundary review											
Future Parliamentary	Pendle and	Pendle and Clitheroe County Constituency									
Constituency								-			
Polling District, letters and name 1 December 2023	Parish	Polling place	Disabled Access	Total Electorate	Postal Voters	Voters in person	(Acting) Returning Officer Representa tions	Consultation Response	(Acting) Returning Officer final recommendati ons		
CA Edisford	Edisford and Low Moor Ward, Clitheroe Town Council	Henthorn Community Centre, Hazel Grove, Clitheroe BB7 2PY	Yes	1934	182	1752	No comment	No response received	No changes to be made to the Polling District or Polling Place		
CB Low Moor	Edisford and Low Moor Ward, Clitheroe Town Council	St Ann's Court Low Moor, Clitheroe BB7 2NW	Yes	848	106	742	No comment	No response recevied	No changes to be made to the Polling District or Pollng Place		

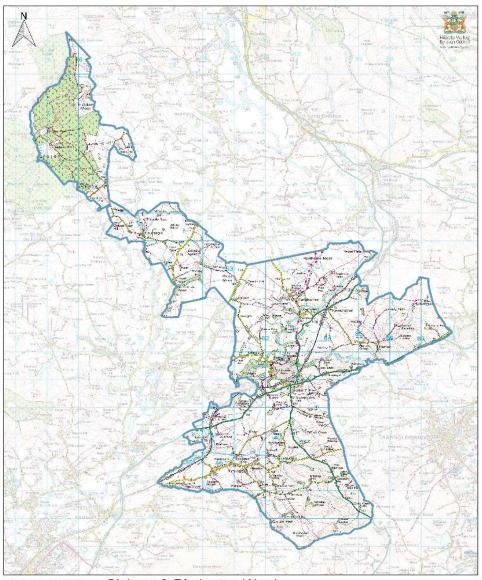


Scale: 1:6,749 Edisford & Low Moor Ward

Date: 27 Apr 2018 © Grown copyright and database rights 2018 Ordinance Survey 100019541. You are permitted to use this data solely to enable you contexcord to, or interact with the data. You are not permitted to copy, sub-licence, distribute or sell any of this data to third patters in any form.

Ward	Gisburn & Rimington										
Parliamentary Constituency pre - boundary review	Ribble Valley	Ribble Valley County Constituency									
Future Parliamentary Constituency	Ribble Valley	Ribble Valley County Constituency									
Polling District, letters and names 1 December 2023	Parish	Polling place	Disabled Access	Total Electorate	Postal Voters	Voters in person	(Acting) Returning Officer Representati ons	Consultation response	(Acting) Returning Officer final recommendat ions		
SE Gisburn Forest	Bolton By Bowland, Gisburn Forest and Sawley	Tosside Community Hall, Tosside, Skipton BD23 4SQ	Yes	113	14	99	No comment	No response received	No changes to be made to the Polling District or Pollng Place		
SK1 Gisburn	Gisburn	Gisburn Festival Hall, Bentlea Road, Gisburn, Clitheroe BB7 4ET	Yes	450	44	406	No comment	No response received	No changes to be made to the Polling District or Pollng Place		
SK2 Horton	Horton	Gisburn Festival Hall, Bentlea Road, Gisburn, Clitheroe BB7 4ET	Yes	91	13	78	No comment	No response received	No changes to be made to the Polling District or Pollng Place		
SL1 Middop	Middop Ward, Rimington & Middop	Rimington Memorial Institute, Stopper Lane, Rimington Clitheroe BB7 4DU	Yes	40	7	33	No comment	No response received	No changes to be made to the Polling District or Pollng Place		
SL2 Rimington	Rimington Ward, Rimington & Middop	Rimington Memorial Institute, Stopper Lane, Rimington Clitheroe BB7 4DU	Yes	346	44	302	No comment	No response received	No changes to be made to the Polling District or		

									Pollng Place
SM1 Newsholme	Newsholme and Paythorne	Paythorne Methodist Chapel, Kiln Lane, Paythorne, Clitheroe BB7 4JD	No	35	1	34	The building entrance has a small step which cannot be overcome with a ramp. Due to the location however, there is no other viable alternative.	No response received	No changes to be made to the Polling District or Pollng Place
SM2 Paythorne	Newsholme and Paythorne	Paythorne Methodist Chapel, Kiln Lane, Paythorne, Clitheroe BB7 4J	No	71	10	61	The building entrance has a small step which cannot be overcome with a ramp. Due to the location however, there is no other viable alternative.	No response received	No changes to be made to the Polling District or Pollng Place

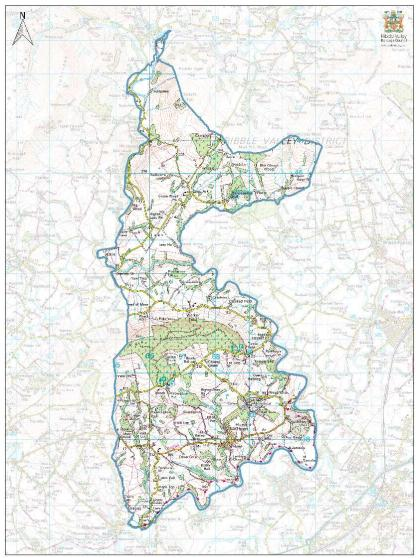


Scale: 1:52,803 Gisburn & Rimington Ward

Date: 27 Apr 2018 © Own oppying t and database rights 2018 Ordinance Sc. New 1000;8641. You are permitted to use this data solely to analogy you contended to ope interact with, the organisation that provided you with the data. You are not permitted to copy, sub-licence, distribute or sell any of this data to third parties in any form.

Ward	Hurst Green	Hurst Green & Whitewell									
Parliamentary Constituency pre - boundary review	Ribble Valle	Ribble Valley County Constituency									
Future Parliamentary Constituency	Ribble Valle	Ribble Valley County Constituency									
Polling District, letters and name 1 December 2023	Parish	Polling place	Disabled Access	Total Electorate	Postal Voters	Voters in person	(Acting) Returning Officer Representations	Consultation response	(Acting) Returning Officer final recommen dations		
CK Hurst Green/Stonyhurst	Hurst Green & Stonyhurst Ward, Aigton, Bailey & Chaigley	ABC Memorial Hall, Avenue Road, Hurst Green, Clitheroe BB7 9QQ.	Yes	578	68	510	No comment	No response received	No changes to be made to the Polling District or Pollng Place		
CL Chaigley	Chaigley Ward, Aigton Bailey & Chaigley	Bashall Eaves Village Hall, Clitheroe Road, Bashall Eaves BB7 3DA	Yes	169	23	146	No comment	No response received	No changes to be made to the Polling District or Pollng Place		
CW Dutton	Dutton	Dutton Hall, Gallows Lane, Dutton PR3 3XX	No	161	21	140	The building is not accessible due to shallow steps at the entrance. This can be overcome by the provision of a ramp.	No response received	No changes to be made to the Polling District or Pollng Place		
SH Bowland Forest Lower Division	Bowland Forest Lower Division	Whitewell Social Club, Forest of Bowland Clitheroe	Yes	124	10	114	No comment	No response received	No changes to be made to		

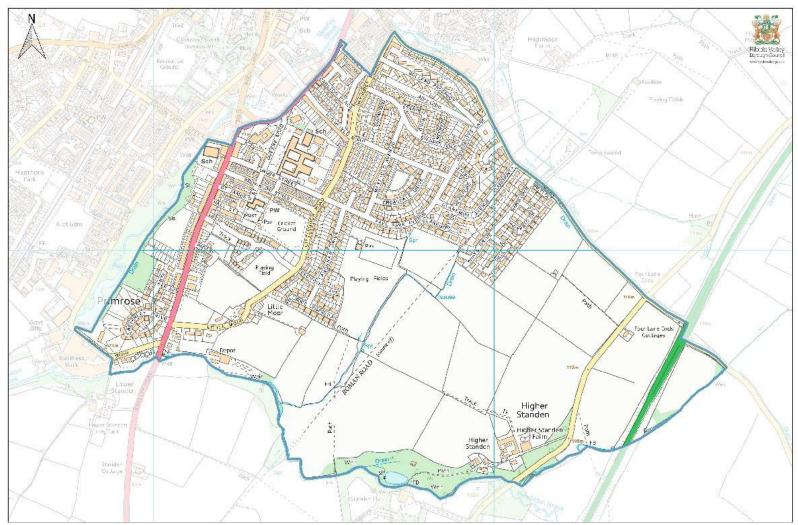
	BB7 3AT				the Polling
					District or
					Pollng
					Place



Scale: 1:42,643 Hurst Green & Whitewell Ward

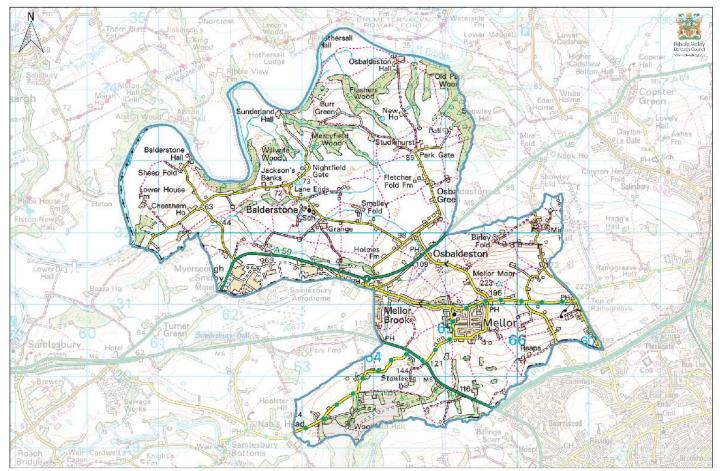
Date: 27 Apr 2018 © Own oppying it and database rights 2018 Ordinance Sc. ney 1000;9941. You are permitted to use tris data solely to a rable you so reasond to, or interact wire, the organisation that provided you with the data. You are not permitted to copp, sub-tience, distribution or will any of this data to tind paties in any form.

Ward	Littlemoo	Littlemoor								
Parliamentary	Ribble Va	Ribble Valley County Constituency								
Constituency pre -										
boundary review										
Future Parliamentary	Pendle a	Pendle and Clitheroe County Constituency								
Constituency										
Polling District, letters and name 1 December 2023	Parish	Polling place	Disabled Access	Total Electorate	Postal Voters	Voters in person	(Acting) Returning Officer Representati ons	Consultation response	(Acting) Returning Officer final recommenations	
CE Littlemoor	Littlemoor Ward, Clitheroe Town Council	St James's Church, St James's Street, Clitheroe BB7 1HH	Yes	2671	300	2371	No comment	No response	No changes to be made to the Polling District or Pollng Place	



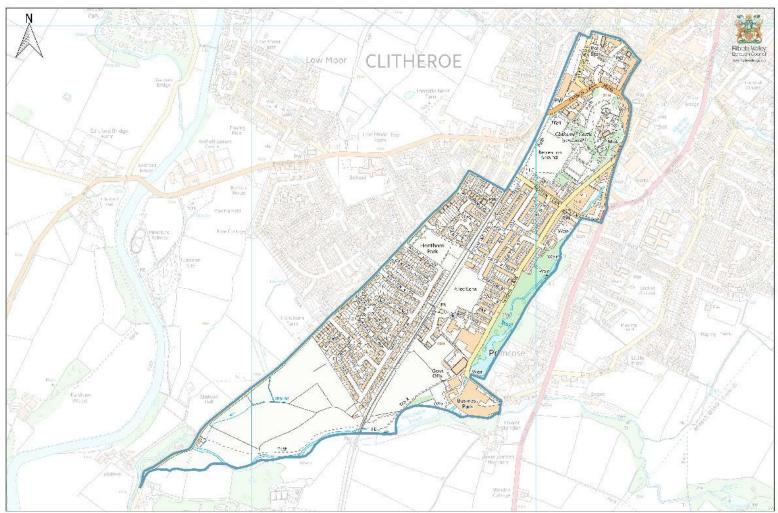
Scale: 1:5,605 Littlemoor Ward

Ward	Mellor	Mellor									
Parliamentary Constituency pre - boundary review	Ribble Valle	Ribble Valley County Constituency									
Future Parliamentary Constituency	Ribble Valle	y County Constitue	ency								
Polling District, letters and name 1 December 2023	Parish	Polling place	Disabled Access	Total Electorate	Postal Voters	Voters in person	(Acting) Returning Officer Representations	Consultati on response	(Acting) Returning Officer final recommendations		
DA Balderstone	Balderstone	Mellor Brook Community Centre, Whalley Road Mellor Brook BB2 7PS	Yes	320	58	262	No comment	No response	No changes to be made to the Polling District or Pollng Place		
DB Mellor	Mellor	Mellor Village Hall Mellor Lane, Mellor BB2 7EW	Yes	1828	305	1523	No comment	No response	No changes to be made to the Polling District or Pollng Place		
DC Osbaldeston	Osbaldeston	St Mary's Church, Longsight Road, Osbaldeston	Yes	141	20	121	No comment	No response	No changes to be made to the Polling District or Pollng Place		



Scale: 1:23,839 Mellor Ward

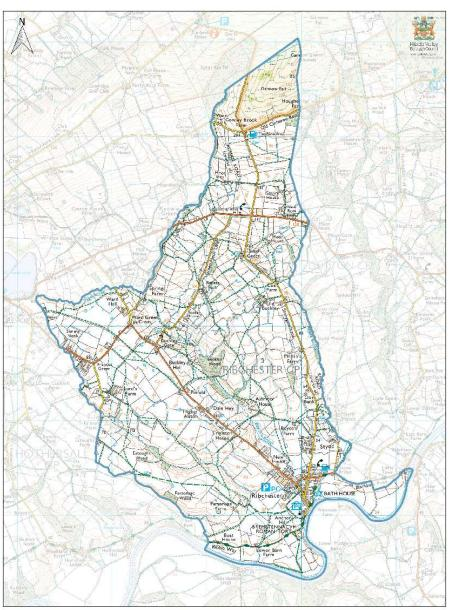
Ward	Primrose	Primrose												
Parliamentary Constituency pre - boundary review	Ribble Valley	Ribble Valley County Constituency												
Future Parliamentary Constituency	Pendle and C	Pendle and Clitheroe County Constituency												
Polling District, letters and name 1 December 2023	Parish	Polling place	Disabled Access	Total Electorate	Postal Voters	Voters in person	(Acting) Returning Officer Representations	Consultation Response	(Acting) Returning Officer final recommendations					
CF Primrose	Primrose Ward, Clitheroe Town Council	Primrose Clitheroe Yes 2599 230 2369 No comment No response made to the Community Clitheroe Church, Polling District or												



Scale: 1:6,564 Primrose Ward

Date: 27 Apr 2018 © Crown copyright and database rights 2015 Ordinance Survey (2001)59/11. You are permitted to use this data solely to enable you us respond to, or interact with, the organisation that provided you with the data. You are not permitted to copy, sub-flicence, distribute or set any of this data to third parties in any form.

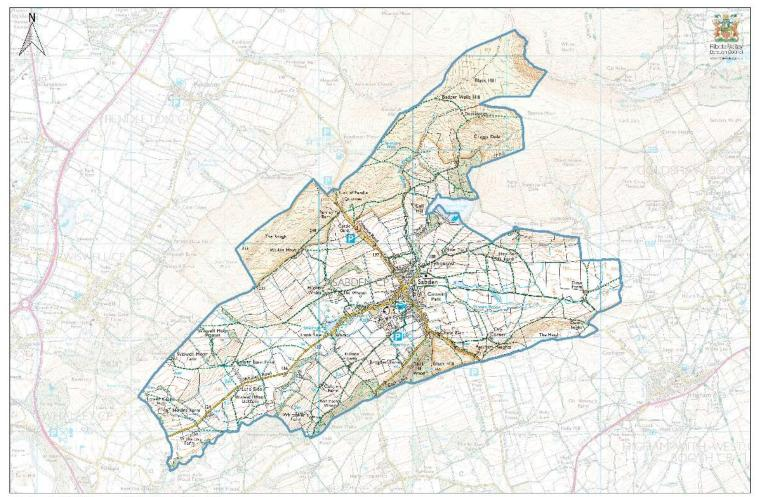
Ward	Ribchester	Ribchester											
Parliamentary Constituency pre - boundary review	Ribble Valle	Ribble Valley County Constituency											
Future Parliamentary Constituency	Ribble Valle	Ribble Valley County Constituency											
Polling District, letters and name 1 December 2023	Parish	Polling place	Disabled Access	Total Electorate	Postal Voters	Voters in person	(Acting) Returning Officer Representations	Consultation response	(Acting) Returning Officer final recommendations				
CX2 Ribchester	Ribchester	Ribchester Sports & Social Club, Church Street, Ribchester PR3 3YE	Yes	1192	134	1058	No comment	No response received	No changes to be made to the Polling District or Pollng Place				



Scale: 1:16,216 Ribchester Ward

Date: 27 Apr 2018 © Orown copyrig* 1 and database rights 2018 Ordnance Survey 1000:8941. You are permitted to use this data solely to enable you consecuted by or interest with, the organisation that provided you with the data. You are not permitted to ropy, sub-licence, distribute or rell any of this data to tind pathes in any form.

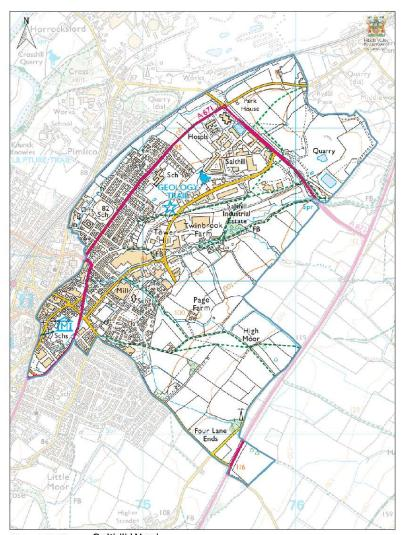
Ward	Sabden	Sabden											
Parliamentary Constituency pre - boundary review	Ribble \	Ribble Valley County Constituency											
Future Parliamentary Constituency	Pendle	Pendle and Clitheroe County Constituency											
Polling District, letters and name 1 December 2023	Parish	Polling place	Disabled Access	Total Electorate	Postal Voters	Voters in person	(Acting) Returning Officer Representations	Consultation response	(Acting) Returning Officer final recommendations				
CJ Sabden	Sabden												



Scale: 1:19,182 Sabden Ward

Date: 27 Apr 2018 © Grown copyright and database rights 2018 Ordinance Survey (200186/1). You are permitted to use this data solely to enable you to respond to, or interact with, the organisation that, provided you with the data. You are not permitted to copy, subjective, distribute or sell any of this data to third parties in any form.

Ward	Salthill	Salthill												
Parliamentary Constituency pre - boundary review	Ribble Va	Ribble Valley County Constituency												
Future Parliamentary Constituency	Pendle a	Pendle and Clitheroe County Constituency												
Polling District, letters and name 1 December 2023	Parish	Polling place	Disabled Access	Total Electorate	Postal Voters	Voters in person	(Acting) Returning Officer Representations	Consultation response	(Acting) Returning Officer final recommenations					
CD Salthill	Clitheroe Town Council – Salthill Ward	Clitheroe Football Club, Shawbridge Street, Clitheroe BB7 1NA	Yes	2607	346	2261	No comment	No response received	No changes to be made to the Polling District or Polling Place					

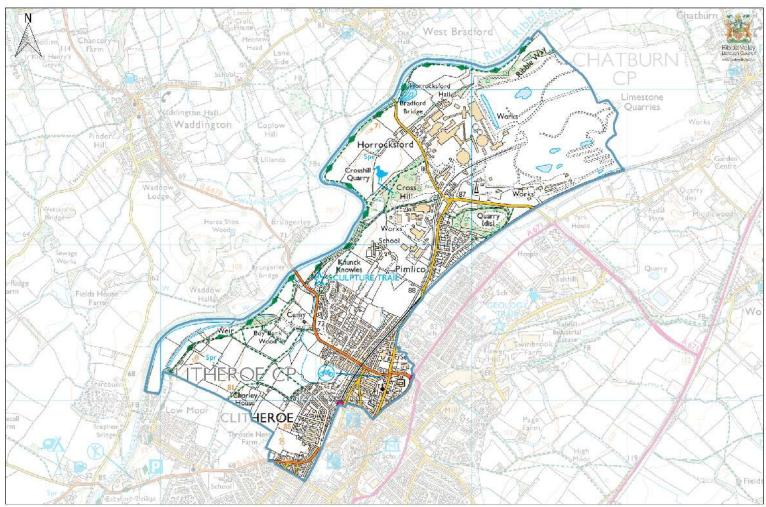


Scale: 1:8,729 Salthill Ward

Date: 27 Apr 2018 de Down copyright and disablase rights 2028 Ordinance 5, very 100016941, You are permitted to use this data solely to a rabe you so respond to, or interact

when the provided you with the data. You are not permitted to copyr, as blemmo, detroute or or reliancy of this data to truly dismost and the data to truly dismost an or reliancy of this data to truly dismost an or reliancy of this data to truly dismost an or reliancy of this data to truly dismost an or reliancy of this data to truly dismost an or reliancy of this data to truly dismost and the data

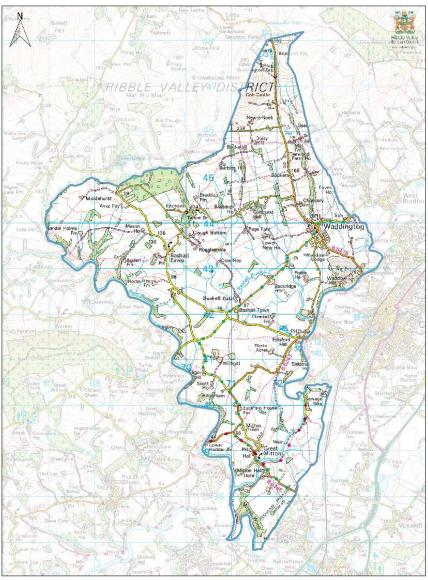
Ward	St. Mary	S											
Parliamentary Constituency pre - boundary review	Ribble Va	Ribble Valley County Constituency											
Future Parliamentary Constituency	Pendle a	Pendle and Clitheroe County Constituency											
Polling District, letters and name 1 December 2023	Parish	Polling place	Disabled Access	Total Electorate	Postal Voters	Voters in person	(Acting) Returning Officer Representa tions	Consultation response	(Acting) Returning Officer final recommendations				
CC St Mary's	St Mary's Ward, Clitheroe Town Council	St Mary's St Mary Magdalen's Church, Church Clitheroe Street, Clitheroe BB7 2D 2525 397 2128 No comment Street, Clitheroe BB7 2D No response received No changes to be made to the Polling District or Polling Place											



Scale: 1:11,853 St Mary's Ward

Date: 27 Apr 2018 © Crown copyright and database rights 2018 Ordinance 5, recy 1000:5911. You are permitted to use this data solely to enable you are permitted to use this data solely to enable

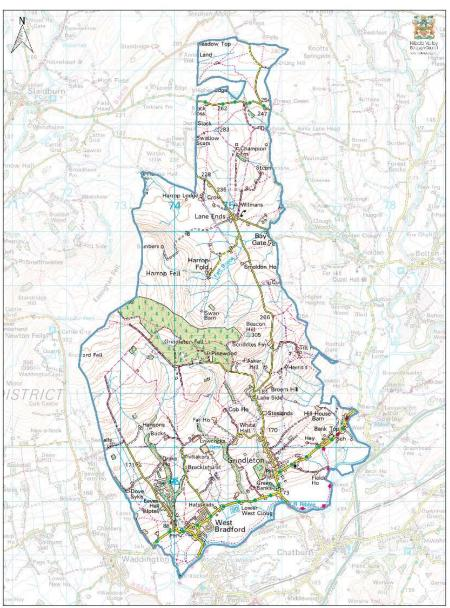
Ward	Waddington,	Waddington, Bashall Eaves and Mitton												
Parliamentary Constituency pre - boundary review	Ribble Valley	Ribble Valley County Constituency												
Future Parliamentary Constituency	Ribble Valley County Constituency													
Polling District, letters and name 1 December 2023	Parish	Polling place Disabled Access Disabled Voters Disabled Access Disabled												
SC Waddington	Waddington	St Helen's Church Edisford Road, Waddington BB7 9PH	Yes	847	106	741	No comment	No response received	No changes to be made to the Polling District or Pollng Place					
SA Bashall Eaves	Bashall Eaves Ward, Bashall Eaves & Mitton	Bashall Eaves Village Hall, Clitheroe Road, Bashall Eaves BB7 3DA	Yes	142	13	129	No comment	No response received	No changes to be made to the Polling District or Pollng Place					
CT2 Little Mitton	Little Miton Ward, Bashall Eaves & Mitton	All Hallows Church, Church Lane, Mitton BB7 9PH	Yes	27	6	21	No comment	No response received	No changes to be made to the Polling District or Pollng Place					
SB Mitton	Great Mitton Ward, Bashall Eaves & Mitton	All Hallows Church, Church Lane, Mitton BB7 9PH	Yes	180	21	159	No comment	No response received	No changes to be made to the Polling District or Pollng Place					



Scale: 1:32,236 Waddington, Bashall Eaves & Mitton Ward

Date: 27 Apr 2018 © Grown copyright and database rights 2019 Ordnance S. revy 1000:9941. You are permitted to use this data solely to a rable you to respond to, or interact with, the argainstation that proceeding you with the data. You are not per mitted to copy, sub-disease, distribution or self-any of this data to time parties in any form.

Ward	West Brad	ford & Grindlet	on											
Parliamentary Constituency pre - boundary review	Ribble Val	Ribble Valley County Constituency												
Future Parliamentary Constituency	Ribble Val	ibble Valley County Constituency												
Polling District, letters and name 1 December 2023	Parish	rish Polling place Disabled Access Electorate Voters in Person Representations Consultation (Acting) Returning Officer Response Officer final recommendations												
SN Grindleton 1	Grindleton	Grindleton Pavillion, Sawley Road, Grindleton BB7 4QS	Yes	527	42	485	No comment	No response received	No changes to be made to the Polling District or Pollng Place					
SP West Bradford	West Bradford	West Bradford Village Hall, Grindleton Road, West Bradford BB7 4TE	Yes	693	66	627	No comment	No response received	No changes to be made to the Polling District or Pollng Place					
SO Grindleton 2	Grindleton	Harrop Chapel, Harrop Fold, Bolton By Bowland BB7 4TN	Yes	98	15	83	No comment	No response received	No changes to be made to the Polling District or Pollng Place					

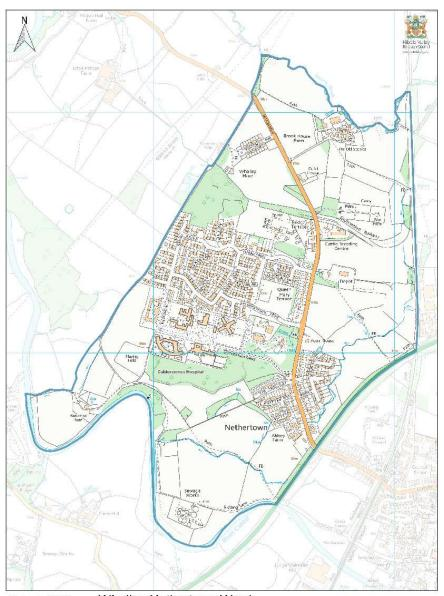


Scale: 1:28,501 West Bradford & Grindleton Ward

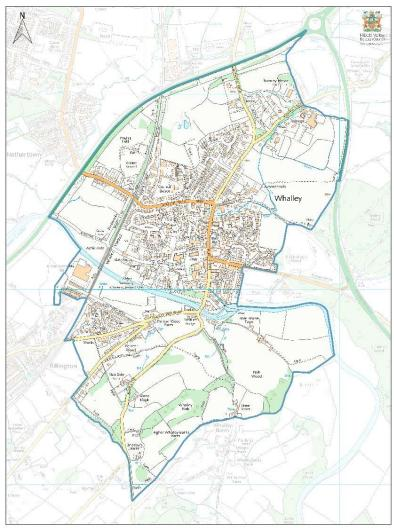
Date: 27 Apr 2018 © Orown copyright and database rights 2018 Ordnance S. ney 100019641. You are permitted to use this data solely to enable you to respond to, or interest wire, the organisation that provided you with the data. You are not permitted to copy, sub-licence, distribute or sell any of this data to time parties in any form.

Ward	Whalley Ne	Whalley Nethertown												
Parliamentary Constituency pre - boundary review	Ribble Valle	Ribble Valley County Constituency												
Future Parliamentary Constituency	Ribble Valle	Ribble Valley County Constituency												
Polling District, letters, and name 1 December 2023	Parish	Polling place	Disabled Access	Total Electorate	Postal Voters	Voters in person	(Acting) Returning Officer Representations	Consultation Response	(Acting) Returning Officer Representatio ns					
CV3 Whalley Nethertown	Nethertown Ward, Whalley	Whalley Village Hall, Accrington Road, Whalley, BB7 2TD	No	1101	137	964	It could be confusing for voters at a station that also has elections for the Pendle and Clitheroe Constituency. An alternative polling venue should be considered for Whalley Nethertown.	There was no provision for a polling station in the ward even though mobile polling stations were provided in other wards. Electors had to travel into the centre of Whalley to vote. It is also a really good idea to give the electors the correct ward to vote inthe Acting Returning Officer, Rose Rouse and myself have	I have considered all locations in the Ward of Nethertown and there is no suitable location to place a mobile polling place, which would also have adequate disabled parking and which would be easily accessible by foot. I consider however that					

		inspected the Schedule document and have no comment to make relating to the polling places which fall within the future parliamentary constituency of Pendle and Clitheroe other than agreeing with the representations of the Returning Officer in relation to the ward of Whalley Nethertown as we feel it could be confusing for voters at a polling station that also has an election for the Ribble Valley Parliamentary Constituency and	the Ward of Nethertown should have a separate polling place for the reasons set out in my earlier representation. My final recommendatio n is that this be at Whalley Library,1 Abbotts Croft, Whalley, Clitheroe BB7 9RR. Whilst this is not in the Ward it is significantly nearer the Ward boundary, has sufficient disabled parking and is
		Parliamentary	disabled



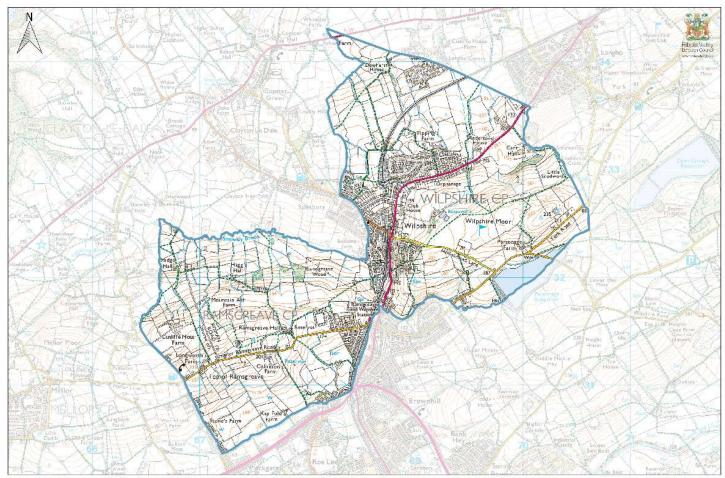
Ward	Whalley & F	Painter Wood											
Parliamentary Constituency pre - boundary review	Ribble Valle	Ribble Valley County Constituency											
Future Parliamentary Constituency	Pendle & Cl	itheroe Count	y Constitu	ency									
Polling District, letters and name, 1 December 2023	Parish	arish Polling place Disabled Access Disabled Flectorate Voters Postal Voters in Postal											
CV1 Whalley Abbey	Whalley Abbey Ward, Whalley	Whalley Village Hall, Accrington Road, Whalley, BB7 9TD	Yes	1902	194	1706	No comment	No response received	No changes to be made to the Polling District or Pollng Place				
DE2 Painter wood	Painter Wood Ward, Billington and Langho	Whalley Village Hall, Accrington Road, Whalley, BB7 9TD	Yes	477	45	432	No comment	No response received	No changes to be made to the Polling District or Pollng Place				



Scale: 1:6,842 Whalley & Painter Wood Ward

Date: 27 Apr 2018 & Own oppying 1 and database rights 2013 Ordinance Sc. New XX00036941. You are permitted to use 1 is data solely to e ratio e you, no respond to, or interest
with, the organisation that provided you with the data, You are not permitted to copy, out-income, distroction or will any of this dark to trivid partners in any form.

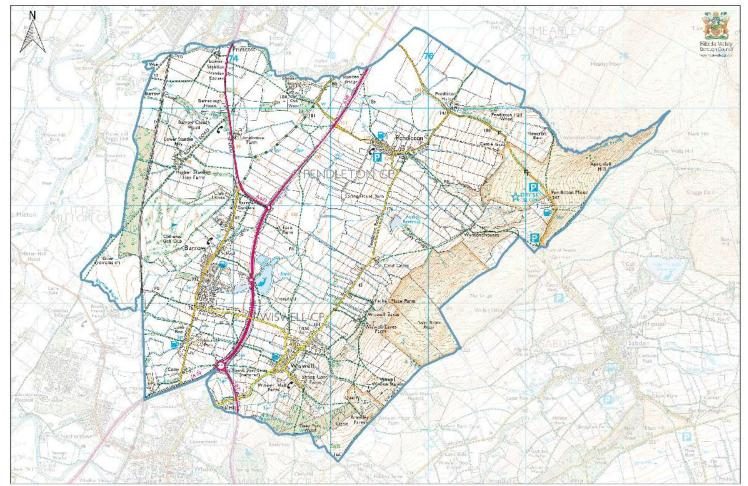
Ward	Wilpshire	Wilpshire & Ramsgreave												
Parliamentary Constituency pre - boundary review	Ribble Va	libble Valley County Constituency												
Future Parliamentary Constituency	Ribble Va	libble Valley County Constituency												
Polling District, letters and name, 1 December 2023	Parish	arish Polling place Disabled Access Disabled Access Postal Voters Person Returning Officer Representations (Acting) Consultation (Acting) Returning Officer Representations												
DJ Wilpshire	Wilpshire	Wilpshire Methodist Church, Ribchester Road, Wilpshire BB1 9HU	Yes	2003	281	1722	No comment	No response received	No changes to be made to the Polling District or Polling Place					
DD Ramsgreave	Ramsgre ave	Portakabin, Ramsgreave, Blackburn BB1 9BH	Yes	595	75	520	Whilst not ideal, there is no other viable option in the vicinity and the portacabin is due to inclusion of ramp	Happy with existing arrangements in our ward	No changes to be made to the Polling District or Pollng Place					



Scale: 1:16,106 Wilpshire & Ramsgreave Ward

Date: 27 Apr 2018 © Grown copyright and dulabase rights 2018 Ordinance 5, very 1000;56/11. You are permitted to use this data solely to enable you as respond to, or interact with, the organisation that, provided you with the dulat. You are not permitted to copy. submitted to copy.

Ward	Wiswell 8	& Barrow												
Parliamentary Constituency pre - boundary review	Ribble Va	Ribble Valley County Constituency												
Future Parliamentary Constituency	Pendle &	Pendle & Clitheroe County Constituency												
Polling District, letters, and name 1 December 2023	Parish	Polling place	Disabled Access	Total Electorate	Postal Voters	Voters in person	(Acting) Returning Officer Representations	Consultation Response	(Acting) Returning Officer final recommendations					
CS Wiswell	Wiswell	Portakabin, Adjacent to Coronation Gardens, Wiswell	Yes	252	24	228	Whilst not ideal, there is no other viable option in the vicinity and the portacabin is accessible due to inclusion of ramp.	No respone received	No changes to be made to the Polling District or Polling Place					
CR Pendleton	Pendleton	Pendleton Village Hall, Main Street, Pendleton BB7 1PT	Yes	103	1	102	No comment	No response received	No changes to be made to the Polling District or Pollng Place					
CQ Barraclough	Pendleton	Barrow Primary School, Old Row, Barrow BB7 9AZ	Yes	75	16	59	No comment	No response received	No changes to be made to the Polling District or Pollng Place					
CT1 Barrow	Barrow	Barrow Primary School, Old Row, Barrow BB7 9AZ	Yes	1468	169	1299	No comment	No response received	No changes to be made to the Polling District or Pollng Place					
CT3 Lamb Roe	Whalley	Barrow Primary School, Old Row, Barrow BB7 9AZ	Yes	338	39	299	No comment	No response received	No changes to be made to the Polling District or Pollng Place					



Scale: 1:18,188 Wiswell & Barrow Ward

Date: 27 Apr 2018 © Grown copyright and database rights 2018 Ordnance Survey 100018641. You are permitted to use this data subtly to enable you a respond to, or interact with, the organisation that provided you with the data. You are not permitted to copy, subtlemed, distribute or self any of this data to third part as in any form.